## Virtual Public Meeting

October 12,  $2020 \mid 6:30 - 7:30 \text{ p.m.}$ 





**Project Brays: South Rice and Chimney Rock Bridges** and Meyergrove Stormwater Detention Basin

Project IDs: D100-00-00-B030 and D500-11-00-E001

Bond Projects C-11 and Z-02

### **Meeting Overview**

Introduction	6:30 – 6:35 pm
<ul> <li>Project Presentation, including:</li> <li>Project Design</li> <li>Project Benefits</li> <li>Project Timeline</li> </ul>	6:35 – 6:50 pm
Virtual Q&A Session	6:50 – 7:30 pm
Meeting Concludes	7:30 pm





#### **How to Participate**

To ask a questions during the meeting presentation, please use the chat feature at the bottom of your screen

- Any questions not addressed during tonight's Q&A will receive a response from the Flood Control District after the event. Meeting information and video will be available on: <a href="mailto:ProjectBrays.org">ProjectBrays.org</a> or the Flood Control District's YouTube Channel
- Residents are also encouraged to submit comments/questions during the public comment period from 10/12/2020 10/26/2020 at:
  - HCFCD.ORG/Meyergrove
  - ProjectBrays.org/SouthRice
  - ProjectBrays.org/ChimneyRock

#### Joining the Meeting

October 12, 2020 6:30 p.m. to 7:30 p.m.

Join online at:
PublicInput.com/BraysBB

Join by phone at 855-925-2801 (Meeting Code: 9357)





## Marcus Stuckett, P.E., CFM Engineering Division Director







#### **Harris County Flood Control District**

- A special purpose district created in 1937 by the Texas Legislature
- In response to floods that devastated the Houston-area in 1929 and 1935
- Serves as a local partner to leverage federal dollars for flood damage reduction
- Harris County Commissioners Court serves as our board of directors or governing body



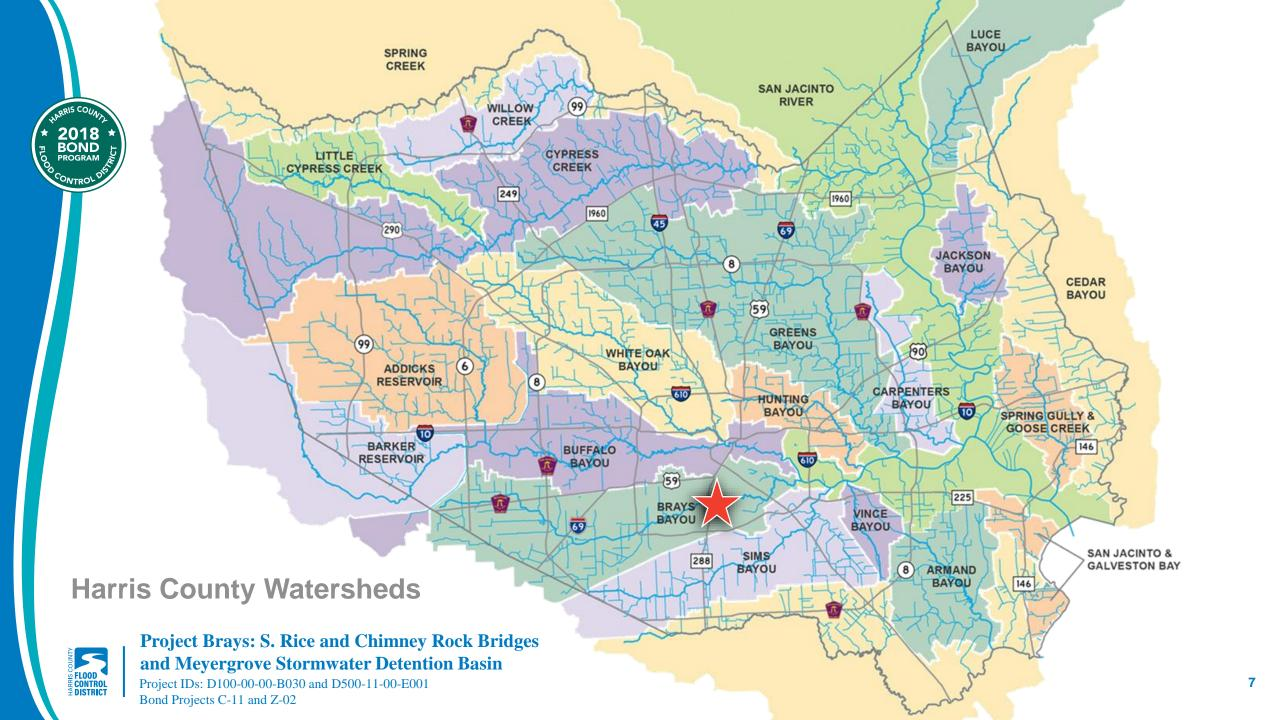


#### **Our Mission**

Provide flood damage reduction projects that work, with appropriate regard for community and natural values.







### Why Our Area Floods

- Prone to extreme rainfall including tropical storms, and hurricanes
- Flat, slow-draining landscape
- Clay soils that do not soak up excess rainfall quickly





#### **Jurisdiction**

The Flood Control District works with other agencies, and shares jurisdiction over flooding issues in Harris County.









#### Bond Approved on August 25, 2018















#### As updated May 2020

- 181 projects across all watersheds (144 initiated fourth quarter 2020)
- 38 projects added based on community input (\$400M+)

\$2.5B Bond funds

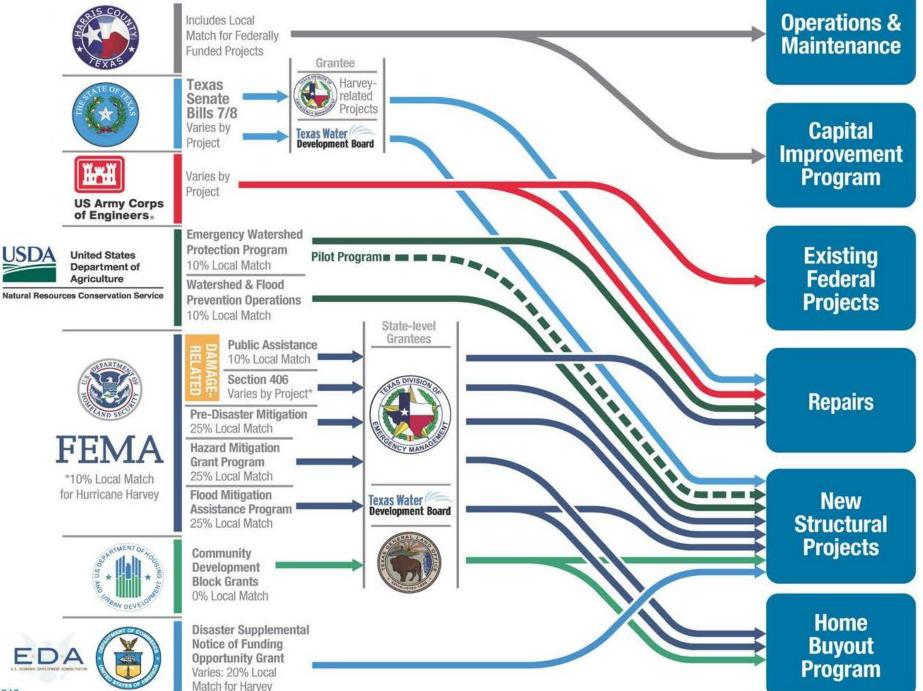
+ ~\$2.4B Partner funds (\$680M received)

= ~\$4.9B Total anticipated



### How is COUNTY တ် FLOOD **ECONTROL ≜DISTRICT**

funded for disaster recovery & resiliency?







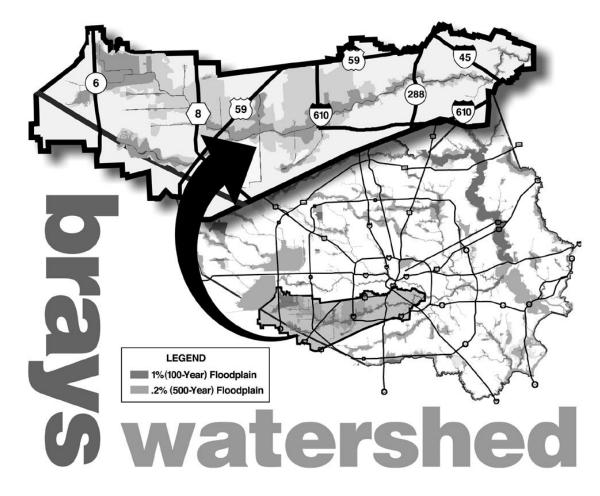
## Project Overview Brays Bayou Watershed





#### **Brays Bayou Watershed Overview**

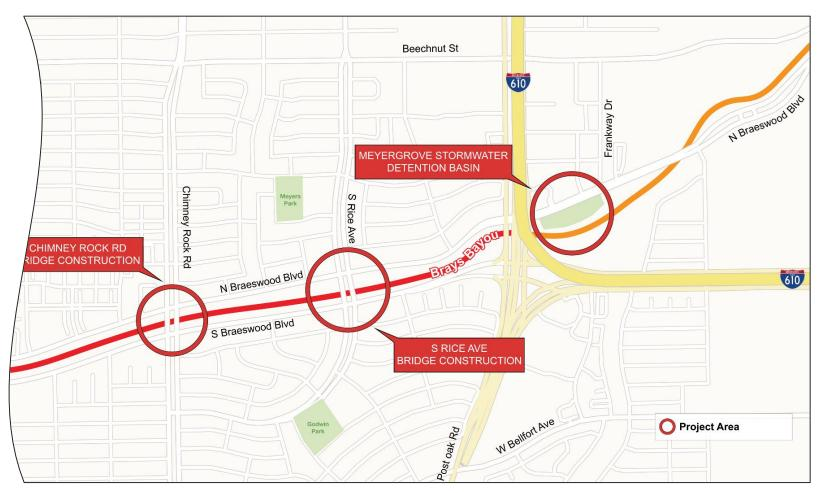
- Approximately 128 square miles
- Population of more than 700,000
- 31 miles long from mouth of ship channel to Highway 6





#### **Project Overview Map**

- Project ID: D100-00-00-B030 and D500-11-00-E001
- Bond Project C-11 and Z-02





#### **South Rice Ave Bridge**









#### **Chimney Rock Rd Bridge**



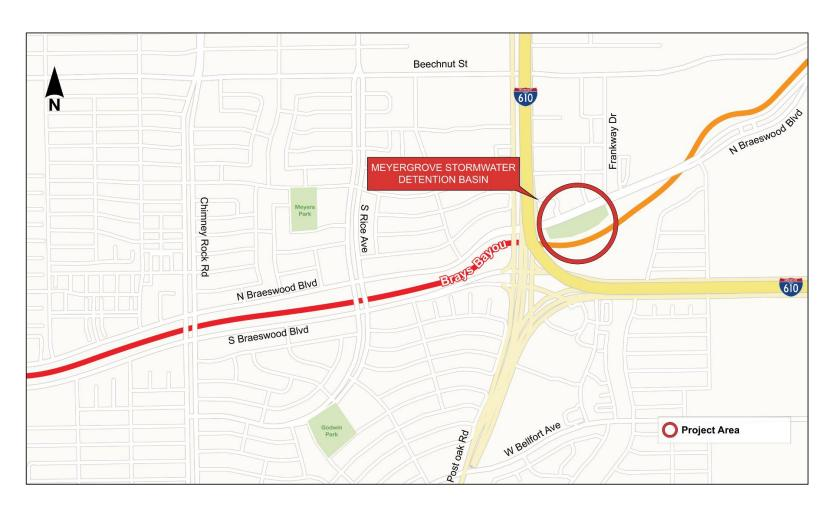






#### Meyergrove Stormwater Detention Basin





**Location:** Along Braeswood Boulevard and Brays Bayou, just east of 1610.





#### Meyergrove Stormwater Detention Basin

- Project: Construction of three interconnected wet bottom detention basins (Final phase of construction)
  - Installation of new drainage pipe to transfer overflow stormwater
  - Tree planting once construction is completed



#### **Wet Bottom Basin**

Can include a permanent water pool, a vegetated shelf, and a bottom shelf.



#### **Meyergrove Stormwater Detention Basin**





#### **Benefit:**

The basins will hold more than 21 million gallons of stormwater during heavy rain events.



### **Project Timeline**

- S. Rice and Chimney Rock Bridges:
  - Estimated Start Winter 2020/2021
  - Estimated End Winter 2021/2022
- Meyergrove Stormwater Detention Basin:
  - Estimated Start Early 2021
  - Estimated End Fall 2021





## We want to hear from you!

Please visit <u>HCFCD.ORG/Meyergrove</u> or <u>ProjectBrays.org</u> to learn more about these projects, ask questions, and sign up for our mailing list.





#### **How to Participate**

To ask a questions during the meeting presentation, please use the chat feature at the bottom of your screen

- Any questions not addressed during tonight's Q&A will receive a response from the Flood Control District after the event. Meeting information and video will be available on: <a href="mailto:ProjectBrays.org">ProjectBrays.org</a> or the Flood Control District's YouTube Channel
- Residents are also encouraged to submit comments/questions during the public comment period from 10/12/2020 10/26/2020 at:
  - HCFCD.ORG/Meyergrove
  - ProjectBrays.org/SouthRice
  - ProjectBrays.org/ChimneyRock

#### Joining the Meeting

October 12, 2020 6:30 p.m. to 7:30 p.m.

Join online at:
PublicInput.com/BraysBB

Join by phone at 855-925-2801 (Meeting Code: 9357)







# Project Progress & Community Engagement

HCFCD.ORG/2018BondProgram

